SOUTH DAKOTA STATE HISTORIC PRESERVATION OFFICE

HISTORIC SITES SURVEY STRUCTURE FORM MASTER LIST



HISTORIC SIGNIFICANCE

OWNER CODE

F = Federal government

S = State government

L = Local government

P = Private

DOE

Future Eligible Not Eligible NR Eligible

SR Eligible

Tabled

Unevaluated

REASON INELIGIBLE

Lack of Integrity

Less than 50 years old

Outside Period of Significance

NOMINATION STATUS

Board Reject Demolished

DOE

NR Listed

Owner Object

Removed

SR Listed

Tabled

CATEGORY

Building

District

Object

Site

Structure

STRUCTURE DETAILS

FUNCTION (CURRENT AND HISTORIC)

DOMESTIC

COMMERCE/TRADE

SOCIAL

GOVERNMENT

EDUCATION

RELIGION FUNERARY

RECREATION AND CULTURE

AGRICULTURE/SUBSISTENCE

INDUSTRY/PROCESSING/EXTRACTION

HEALTH CARE

DEFENSE

LANDSCAPE

TRANSPORTATION

WORK IN PROGRESS

UNKNOWN

VACANT/NOT IN USE

DEMOLISHED

OTHER

SUB-FUNCTION (CURRENT AND HISTORIC)

DOMESTIC

1. single dwelling

2. multiple dwelling

3. secondary structure

4. hotel

5. institutional housing

6. camp

7. village site

COMMERCE/TRADE

1. business

2. professional

3. organizational

4. financial institution

5. specialty store

6. department store

7. restaurant

8. warehouse

9. trade (archeology)

SOCIAL

1. meeting hall

2. clubhouse

3. civic

GOVERNMENT

1. capitol

3. correctional facility

4. fire station

5. government office

6. diplomatic building

7. custom house

9. public works

10. courthouse

EDUCATION

1. schools

2. college

3. library

4. research facility

5. education-related

RELIGION

2. ceremonial site

3. church school

4. church-related residence

FUNERARY

1. cemetery

2. graves/burials

RECREATION AND CULTURE

1. theater

3. museum

4. music facility

5. outdoor recreation

6. fair

7. monument/marker

8. work of art

AGRICULTURE/SUBSISTENCE

1. processing

2. storage

3. agricultural field

4. animal facility

5. fishing facility or site

6. horticultural facility

7. agricultural outbuilding

8. irrigation facility

INDUSTRY/PROCESSING/EXTRACTION

1. manufacturing facility

2. extractive facility

3. waterworks

4. energy facility

5. communications facility

6. processing site

7. industrial storage

HEALTH CARE

1. hospital

2. clinic

3. sanitarium

4. medical business/office

5. resort

DEFENSE

1. arms storage

2. fortification

3. military facility

4. battle site

5. coast guard facility

6. naval facility 7. air facility

LANDSCAPE

1. parking lot

2. park

3. plaza

4. garden

5. forest 6. unoccupied land

7. underwater

8. natural feature 9. street furniture/object

10. conservation area

TRANSPORTATION

1. rail-related

2. air-related 3. water-related

4. road-related (vehicular)

5. pedestrian-related

WORK IN PROGRESS

UNKNOWN VACANT/NOT IN USE

DEMOLISHED OTHER

FOUNDATION

Brick

Concrete

None

Other Stone

Tile Block Unknown/Not Visible

Wood

2. city hall

8. post office

1. religious facility

3. mortuary

2. auditorium

SOUTH DAKOTA STATE HISTORIC PRESERVATION OFFICE

HISTORIC SITES SURVEY STRUCTURE FORM MASTER LIST



STRUCTURE DETAILS (cont.)

ROOF MATERIAL

Asbestos Asphalt Brick Concrete Fiberglass Metal N/A Other Plastic

Rubber Membrane

Slate Sod Stone Tar Tile

Unknown/Not Visible

Wood

ROOF SHAPE

Arch Conical Cross Gable Dome Flat Gable Gambrel Hip Hipped Gable

Hipped Gable Jerkinhead Mansard Monitor N/A Other Parapet Pyramidal Round Saltbox Shed Truncated Hip

STRUCTURAL SYSTEM

Brick
Chalkrock
Concrete
Earth
Log
Metal
N/A
Other
Stone
Tile Block
Wood Frame

STYLE

Arched Barn Art Deco Beau Arts Colonial Revival Commercial Contemporary Craftsman Czech Barn **Dutch Barn** Egyptian Revival Finnish Barn Folk Victorian Geodesic Dome Gothic Revival International Italianate

Italian Renaissance

Lustron Mansard

Midwest/Transverse Frame

Minimal Traditional

Mission Mixed Moderne

Mountain Horse Barn Neoclassical Revival

Neoclassical/Classical Revival

Neocolonial Neo-French Neo-Mediterranean Neo-Tudor Neo-Victorian No Style Other Pole Barn Post-Modern Prairie Queen Anne

Ranch Renaissance Revival Romanesque Revival Round/Polygonal Barn

Second Empire Shed Shingle Split Level Stick/Eastlake Swedish Barn Tudor Revival

Wisconsin Dairy Barn

TYPE

A-Frame
Bank Barn
Barn
Basement House
Bungalow
Chicken Coop
Cistern
Combination
Commercial
Corn Crib
Cross Gable
Depot
Duplex

Electric Pole

Falsefront Feeder Foursquare Gable and Wing Gable Front Garage Grain Bins Grain Elevator Granary Hog House Irrigation System L Shape Mobile Home Other Prefab House Privy Pyramidal Quonset Raised Barn Rectangular

Root/Storm Cellar

Shed
Side Gable
Silo
Silo
Sod House
T Shape
Water Tower
Well
Well House
Windmill

Round

WALLS

Adobe Aluminum Asbestos Asphalt Brick Chalkrock Concrete Earth Granite Limestone Log Masonite Metal N/A Other Permastone **Plastic** Quartzite Sandstone Slate Stone Stucco Terra Cotta Tile Block Vinyl Wood



| SITE INFORMATION | | | | | | | | | |
|---------------------------|-------|----------------|----------|-----|----|---|---|---|--|
| *SURVEY DATE: | | *ADDRESS: | | | | | | | |
| *SURVEYOR: | | | | | | | | | |
| | | *CITY: | | | | | | | |
| LOCATION DESCRIPTION: | | | | | | | | | |
| ECCATION DESCRIPTION. | | | | | | | | | |
| | | | | | | | | | |
| LEGAL DECORPTION | | | | | | | | | |
| LEGAL DESCRIPTION: | | | | | | | | | |
| *OUADTED 4 | | OMANED MANAE. | | | | | | | |
| *QUARTER 1: | | OWNER NAME: | | | | | | | |
| *QUARTER 2: | | NER ADDRESS: | | | | | | | |
| *TOWNSHIP: *RANGE: | | OWNER CITY: | | | | | | | |
| *SECTION: | | OWNER ZIP: | | | | | | | |
| ACRES: | | QUAD NAME: | | | | | | | |
| OWNER CODE 1: F S L | P | | | | | | | | |
| OWNER CODE 2: F S L | | | | | | | | | |
| OWNER CODE 3: F S L | | | | | | | | | |
| | | | | | | | | | |
| | | | | | | | | | |
| HISTORIC SIGNIFICANCE | | | | | | | | | |
| *DOE: | | REGISTER NAME: | | | | | | | |
| *DOE DATE: | | | | | | | | | |
| REASON INELIGIBLE: | | | | | | | | | |
| | | | | | | | | | |
| | | | CATE | GOR | Y: | | | | |
| NOMINATION STATUS: | | SIGNIFICAN | CE LE | VEL | 1: | N | S | L | |
| DATE LISTED: | | SIGNIFICAN | CE LE | VEL | 2: | N | S | L | |
| REFERENCE NUMBER: | | | | | | | | | |
| HISTORIC DISTRICT RATING: | | CRITERIA 1: | | | | | | | |
| PERIOD: | | CRITERIA 2: | | | | | | | |
| | | CRITERIA 3: | | | | | | | |
| | | CRITERIA 4: | A | В | С | D | | | |
| CICNIFICANCE NOTES. | | | | | | | | | |
| SIGNIFICANCE NOTES: | | | | | | | | | |
| | | | | | | | | | |
| | | | | | | | | | |
| | | | | | | | | | |


^{* =} REQUIRED FIELD



| STRUCTURE DETAILS | | | |
|--------------------------|-----------|-----------------------|---|
| SHPO ID: | | | |
| *PROPERTY NAME: | | | |
| OTHER NAME: | | | |
| | | | |
| CURRENT FUNCTION: | | FOUNDATION: | |
| CURRENT SUBFUNCTION: | | ROOF MATERIAL: | |
| HISTORIC FUNCTION: | | ROOF SHAPE: | |
| HISTORIC SUBFUNCTION: | | STRUCTURAL SYSTEM: | |
| | | STYLE: | |
| OCCUPIED: | YES or NO | TYPE: | |
| ACCESSIBLE: | YES or NO | WALLS: | |
| | | _ | |
| STORIES: | · | SIGNIFICANT PERSON: | |
| *DATE OF CONSTRUCTION: | | CULTURAL AFFILIATION: | |
| | | | |
| | | | |
| ALTERED/MOVED NOTES: | | | |
| | | | |
| | | | |
| | | | |
| | | | |
| INTERIOR NOTES: | | | |
| | | | |
| | | | |
| | | | |
| OTHER NOTES: | | | |
| | | | |
| | | | |
| | | | |
| *PLIVOICAL NOTEC | | | |
| *PHYSICAL NOTES: | | | |
| | | | |
| | | | |
| | | | |
| | | | |
| | | | |
| *UTM ZONE: | | *RESTRICTED: Y or | N |
| *UTM EASTING: | | | |
| *HTM NODTHING: | | | |
| | | | |



SKETCH MAP



| PHOTOGRAPHER: | ROLL NUMBER: | |
|----------------|-------------------|--|
| DATE OF PHOTO: | PHOTO NUMBER: | |
| _ | CAMERA DIRECTION: | |
| | | |

SOUTH DAKOTA STATE HISTORIC PRESERVATION OFFICE

HISTORIC SITES SURVEY BRIDGE AND CEMETERY FORMS MASTER LIST



HISTORIC SIGNIFICANCE

OWNER CODE

F = Federal government S = State government

L = Local government

P = Private

DOE

Future Eligible
Not Eligible
NR Eligible
SR Eligible
Tabled
Unevaluated

REASON INELIGIBLE

Lack of Integrity Less than 50 years old Other

Outside Period of Significance

NOMINATION STATUS

Board Reject Demolished DOE NR Listed Owner Object Removed SR Listed Tabled

CATEGORY

Building
District
Object
Site
Structure

BRIDGE DETAILS

STRUCTURAL SYSTEM

Pin-connected Rigid-connected

TYPE

Arched
Channel Beam
Culvert
Deck
Girder
Other
Pony Truss
Slab
Stringer
T-Beam
Through Truss

STYLE

Bedstead King Post Lattice No Style Other Parker Pratt Pratt Half-Hip Queen Post Warren Warren-Polygonal

MATERIALS

Concrete Other Steel Stone Timber

CEMETERY DETAILS

HISTORIC FUNCTION

Cemetery Graves/Burials

CURRENT FUNCTION

DOMESTIC
COMMERCE/TRADE
SOCIAL
GOVERNMENT
EDUCATION
RELIGION
FUNERARY
RECREATION AND C

RECREATION AND CULTURE AGRICULTURE/SUBSISTENCE INDUSTRY/PROCESSING/

EXTRACTION HEALTH CARE

DEFENSE
LANDSCAPE
TRANSPORTATION
WORK IN PROGRESS
UNKNOWN
VACANT/NOT IN USE
DEMOLISHED

CURRENT SUB-FUNCTION

DOMESTIC

OTHER

- 1. single dwelling
- multiple dwelling
 secondary structure
- 4. hotel
- 5. institutional housing
- 6. camp
- 7. village site

COMMERCE/TRADE

- 1. business
- 2. professional
- 3. organizational
- 4. financial institution
- 5. specialty store
- department store
 restaurant
- 8. warehouse
- 9. trade (archeology)

SOCIAL

- 1. meeting hall
- 2. clubhouse
- 3. civic

GOVERNMENT

- 1. capitol
- 2. city hall
- 3. correctional facility
- 4. fire station
- 5. government office
- 6. diplomatic building
- 7. custom house
- 8. post office
- 9. public works
- 10. courthouse

EDUCATION

- 1. schools
- 2. college
- 3. library
- 4. research facility
- 5. education-related

RELIGION

- 1. religious facility
- 2. ceremonial site
- 3. church school
- 3. Charch 301001
- 4. church-related
- residence

FUNERARY

- cemetery
- 2. graves/burials
- 3. mortuary

RECREATION AND CULTURE

- 1. theater
- 2. auditorium
- 3. museum
- 3. museum
- 4. music facility
- 5. outdoor recreation
- 6. fair
- 7. monument/marker
- 8. work of art

AGRICULTURE/SUBSISTENCE

- 1. processing
- 2. storage
- 3. agricultural field
- 4. animal facility
- 5. fishing facility or site

- 6. horticultural facility
- 7. agricultural outbuilding
- 8. irrigation facility

INDUSTRY/PROCESSING/ EXTRACTION

- 1. manufacturing facility
- 2. extractive facility
- 3. waterworks
- 4. energy facility
- 5. communications facility
- 6. processing site
- 7. industrial storage

HEALTH CARE

- hospital
- 2. clinic
- 3. sanitarium
- 4. medical business/office
- resort

DEFENSE

- 1. arms storage
- 2. fortification
- 3. military facility
- 4. battle site
- 5. coast guard facility
- 6. naval facility
- 7. air facility

LANDSCAPE

- 1. parking lot
- 2. park
- plaza
 qarden
- 5. forest
- 6. unoccupied land
- 7. underwater
- 8. natural feature
- 9. street furniture/object

10. conservation area

TRANSPORTATION

- 1. rail-related
- 2. air-related
- water-related
- road-related (vehicular)
 pedestrian-related

WORK IN PROGRESS

UNKNOWN

VACANT/NOT IN USE

DEMOLISHED

OTHER



| SITE INFORMATION | | | | | | | | | |
|---------------------------|-------|----------------|----------|-----|----|---|---|---|--|
| *SURVEY DATE: | | *ADDRESS: | | | | | | | |
| *SURVEYOR: | | | | | | | | | |
| | | *CITY: | | | | | | | |
| LOCATION DESCRIPTION: | | | | | | | | | |
| ECCATION DESCRIPTION. | | | | | | | | | |
| | | | | | | | | | |
| LEGAL DECORPTION | | | | | | | | | |
| LEGAL DESCRIPTION: | | | | | | | | | |
| *OUADTED 4 | | OMANED MAME | | | | | | | |
| *QUARTER 1: | | OWNER NAME: | | | | | | | |
| *QUARTER 2: | | NER ADDRESS: | | | | | | | |
| *TOWNSHIP: *RANGE: | | OWNER CITY: | | | | | | | |
| *SECTION: | | OWNER ZIP: | | | | | | | |
| ACRES: | | QUAD NAME: | | | | | | | |
| OWNER CODE 1: F S L | P | | | | | | | | |
| OWNER CODE 2: F S L | | | | | | | | | |
| OWNER CODE 3: F S L | | | | | | | | | |
| | | | | | | | | | |
| | | | | | | | | | |
| HISTORIC SIGNIFICANCE | | | | | | | | | |
| *DOE: | | REGISTER NAME: | | | | | | | |
| *DOE DATE: | | | | | | | | | |
| REASON INELIGIBLE: | | | | | | | | | |
| | | | | | | | | | |
| | | | CATE | GOR | Y: | | | | |
| NOMINATION STATUS: | | SIGNIFICAN | CE LE | VEL | 1: | N | S | L | |
| DATE LISTED: | | SIGNIFICAN | CE LE | VEL | 2: | N | S | L | |
| REFERENCE NUMBER: | | | | | | | | | |
| HISTORIC DISTRICT RATING: | | CRITERIA 1: | | | | | | | |
| PERIOD: | | CRITERIA 2: | | | | | | | |
| | | CRITERIA 3: | | | | | | | |
| | | CRITERIA 4: | A | В | С | D | | | |
| CICNIFICANCE NOTES. | | | | | | | | | |
| SIGNIFICANCE NOTES: | | | | | | | | | |
| | | | | | | | | | |
| | | | | | | | | | |
| | | | | | | | | | |

^{* =} REQUIRED FIELD



| BRIDGE DETAILS | |
|--|-----------------------------------|
| SHPO ID: | <u> </u> |
| *DATE BUILT: STRUCTURAL SYSTEM: TYPE: STYLE: MATERIALS: IN USE: YES or NO ACCESSIBLE: YES or NO | *BRIDGE NAME: OTHER NAME: LENGTH: |
| ALTERED/MOVED NOTES: | |
| | |
| | |
| | |
| | |
| | |
| | |
| | |
| | |
| | |
| *UTM ZONE: *UTM EASTING: *UTM NORTHING: | *RESTRICTED: Y or N |



| Sł | (E 1 | CH | I M | <u>AP</u> | | | | | | | | | | | | | _ |
|----|-------------|----|----------------|-----------|--|--|--|--|--|--|--|--|--|--|--|--|---|
| | | | | | | | | | | | | | | | | | |
| | | | | | | | | | | | | | | | | | |
| | | | | | | | | | | | | | | | | | |
| | | | | | | | | | | | | | | | | | |
| | | | | | | | | | | | | | | | | | |
| | | | | | | | | | | | | | | | | | |
| | | | | | | | | | | | | | | | | | |
| | | | | | | | | | | | | | | | | | |
| | | | | | | | | | | | | | | | | | |
| | | | | | | | | | | | | | | | | | |
| | | | | | | | | | | | | | | | | | |
| | | | | | | | | | | | | | | | | | |
| | | | | | | | | | | | | | | | | | |
| | | | | | | | | | | | | | | | | | |
| | | | | | | | | | | | | | | | | | |
| | | | | | | | | | | | | | | | | | |
| | | | | | | | | | | | | | | | | | |
| | | | | | | | | | | | | | | | | | |
| | | | | | | | | | | | | | | | | | |
| | | | | | | | | | | | | | | | | | |
| | | | | | | | | | | | | | | | | | |
| | | | | | | | | | | | | | | | | | |
| | | | | | | | | | | | | | | | | | |
| | | | | | | | | | | | | | | | | | |

| BER: BER: TION: |
|-----------------------|
| ı |



| SITE INFORMATION | | | | | | | | | |
|---------------------------|-------|----------------|----------|-----|----|---|---|---|--|
| *SURVEY DATE: | | *ADDRESS: | | | | | | | |
| *SURVEYOR: | | | | | | | | | |
| | | *CITY: | | | | | | | |
| LOCATION DESCRIPTION: | | | | | | | | | |
| ECCATION DESCRIPTION. | | | | | | | | | |
| | | | | | | | | | |
| LEGAL DECORPTION | | | | | | | | | |
| LEGAL DESCRIPTION: | | | | | | | | | |
| *OUADTED 4 | | OMANED MAME | | | | | | | |
| *QUARTER 1: | | OWNER NAME: | | | | | | | |
| *QUARTER 2: | | NER ADDRESS: | | | | | | | |
| *TOWNSHIP: *RANGE: | | OWNER CITY: | | | | | | | |
| *SECTION: | | OWNER ZIP: | | | | | | | |
| ACRES: | | QUAD NAME: | | | | | | | |
| OWNER CODE 1: F S L | P | | | | | | | | |
| OWNER CODE 2: F S L | | | | | | | | | |
| OWNER CODE 3: F S L | | | | | | | | | |
| | | | | | | | | | |
| | | | | | | | | | |
| HISTORIC SIGNIFICANCE | | | | | | | | | |
| *DOE: | | REGISTER NAME: | | | | | | | |
| *DOE DATE: | | | | | | | | | |
| REASON INELIGIBLE: | | | | | | | | | |
| | | | | | | | | | |
| | | | CATE | GOR | Y: | | | | |
| NOMINATION STATUS: | | SIGNIFICAN | CE LE | VEL | 1: | N | S | L | |
| DATE LISTED: | | SIGNIFICAN | CE LE | VEL | 2: | N | S | L | |
| REFERENCE NUMBER: | | | | | | | | | |
| HISTORIC DISTRICT RATING: | | CRITERIA 1: | | | | | | | |
| PERIOD: | | CRITERIA 2: | | | | | | | |
| | | CRITERIA 3: | | | | | | | |
| | | CRITERIA 4: | A | В | С | D | | | |
| CICNIFICANCE NOTES. | | | | | | | | | |
| SIGNIFICANCE NOTES: | | | | | | | | | |
| | | | | | | | | | |
| | | | | | | | | | |
| | | | | | | | | | |


^{* =} REQUIRED FIELD



| STRUCTURE DETAILS | | | | | |
|-----------------------------|----------|----|----------------|-----------------|--|
| SHPO ID: | - | | | | |
| CULTURAL AFFILIATION: | | | | | |
| CULTURAL AFFILIATION: | | | | | |
| *YRS FROM TOMBSTONES: | | | | | |
| DATE STARTED. | | | | | |
| IN USE: | Y or N | | ACCESSIBLE: | Y or N | |
| HISTORIC FUNCTION: | CEMETERY | or | GRAVES/BURIALS | | |
| CURRENT FUNCTION: | | | | | |
| CURRENT SUBFUNCTION: | | | | | |
| | | | | | |
| *CEMETRY NAME: | | | | | |
| OTHER NAME: | | | | | |
| | | | | | |
| *NOTES: | | | | | |
| | | | | | |
| | | | | | |
| | | | | | |
| | | | | | |
| | | | | | |
| | | | | | |
| | | | | | |
| | | | | | |
| | | | | | |
| *IITM ZONE. | | | *556 | TRICTED. V or N | |
| *UTM ZONE: | | | | IRICIED: I OF N | |
| *UTM EASTING: | | | | | |
| *UTM NORTHING: | | | | | |



SKETCH MAP



| PHOTOGRAPHER: | ROLL NUMBER: | |
|----------------|-------------------|--|
| DATE OF PHOTO: | PHOTO NUMBER: | |
| | CAMERA DIRECTION: | |
| | | |



| INELIGIBLE FORM | |
|-------------------------|---------------------|
| *SURVEY DATE: | *QUARTER 1: |
| *SURVEYOR: | |
| <u> </u> | *TOWNSHIP: |
| *PROPERTY ADDRESS: | |
| *COUNTY: | *SECTION: |
| *CITY: | |
| *DOE: NOT ELIGIBLE | |
| *DOE DATE: | |
| *REASON INELIGIBLE: | |
| | |
| *PROPERTY NAME: | |
| *DATE OF CONSTRUCTION: | |
| *PHYSICAL NOTES: | |
| | |
| | |
| | |
| *UTM ZONE: | *RESTRICTED: Y or N |
| *UTM EASTING: | |
| *UTM NORTHING: | |
| FOR CEMETERIES: | |
| *DATE STARTED: | |
| *YEARS FROM TOMBSTONES: | |
| | |



| SITE INFORMATION | |
|--------------------------------|-----------------------------|
| *SURVEY DATE: | *QUARTER 1: |
| 1011D1/D1/0D | *QUARTER 2: |
| | *TOWNSHIP: |
| *PROPERTY ADDRESS: | *RANGE: |
| *COUNTY: | *SECTION: |
| *CITY: | ACRES: |
| | QUAD NAME: |
| LEGAL DESCRIPTION: | |
| LOCATION DESCRIPTION: | |
| OWNER CODE 1: F S L P | OWNER NAME: |
| OWNER CODE 2: F S L P | OWNER ADDRESS: |
| OWNER CODE 3: F S L P | OWNER CITY: |
| | OWNER STATE: |
| | OWNER ZIP: |
| HISTORIC SIGNIFICANCE | |
| *DOE: | REGISTER NAME: |
| *DOE DATE: | |
| REASON INELIGIBLE: | |
| | SIGNIFICANCE LEVEL 1: N S L |
| NOMINATION STATUS: | |
| DATE LISTED: | |
| REFERENCE NUMBER: | |
| PERIOD: | |
| CATEGORY: | CRITERIA 3: A B C D |
| | CRITERIA 4: A B C D |
| HISTORIC DISTRICT RATING: C or | NC |
| SIGNIFICANCE NOTES: | |
| | |
| | |
| | |
| | |

^{* =} REQUIRED FIELD



| STRUCTURE DETAILS | | | |
|-----------------------------|-----------|--|--|
| SHPO ID: | | | |
| *PROPERTY NAME: | | | |
| OTHER NAME: | | | |
| | | | |
| CURRENT FUNCTION: | | FOUNDATION: | |
| CURRENT SUBFUNCTION: | | ROOF MATERIAL: | |
| HISTORIC FUNCTION: | | | |
| HISTORIC SUBFUNCTION: | | STRUCTURAL SYSTEM: | |
| | | | |
| OCCUPIED: | YES or NO | TYPE: | |
| ACCESSIBLE: | YES or NO | WALLS: | |
| STODIES | | | |
| *DATE OF CONSTRUCTION: | | SIGNIFICANT PERSON:CULTURAL AFFILIATION: | |
| DATE OF CONSTRUCTION. | · | COLTONAL ATTILIATION. | |
| | | | |
| ALTERED/MOVED NOTES: | | | |
| | | | |
| | | | |
| | | | |
| INTERIOR NOTES: | | | |
| | | | |
| | | | |
| | | | |
| OTHER NOTES: | | | |
| | | | |
| | | | |
| | | | |
| | | | |
| *PHYSICAL NOTES: | | | |
| | | | |
| | | | |
| | | | |
| | | | |
| | | | |
| *UTM ZONE: | | *RESTRICTED: Y or N | |
| *UTM EASTING: | | | |
| *UTM NORTHING: | | | |
| | | | |




| ARCHITECTURAL EVALUA | TION | | | | | | |
|---------------------------------------|-------------|---|---------------------|---|---|---|---|
| PORCH TYPE: | | | | | | | |
| PORCH LOCATION: | | | | | | | |
| <u> </u> | | | | | | | |
| | | | | | | | |
| PORCH HEIGHT (ft.): | | | | | | | |
| PORCH ROOF: | | | | | | | |
| | | | | | | | |
| BAYS/TOWERS TYPE: | | | | | | | |
| BAYS/TOWERS LOCATION: | | | | | | | |
| | | | | | | | |
| WINDOW TYPE: | | | | | | | |
| WINDOW LOCATIONS: | | | | | | | |
| | | | | | | | |
| _ | | | | | | | |
| CHIMNEY TYPE: | | | | | | | |
| CHIMNEY LOCATION: | | | | | | | |
| <u> </u> | | | | | | | |
| | | | | | | | |
| DORMERS TYPE: | | | | | | | |
| DORMERS LOCATION: | | | | | | | |
| <u> </u> | | | | | | | |
| | | | | | | | |
| DOOR TYPE: | | | | | | | |
| DOOR LOCATIONS: | | | | | | | |
| | | | | | | | |
| INTERIOR: | | | | | | | |
| | | | | | | | |
| | | | | | | | |
| | | | | | | | |
| ARCHITECTURAL DETAILS: | | | | | | | |
| | | | | | | | |
| | | | | | | | |
| | | | | | | | |
| E = EXCELLENT; F = FAIR; G = G | | | | _ | _ | _ | _ |
| OVERALL CONDITION: E | | | ROOF CONDITION: | | | | |
| FOUNDATION CONDITION E | | | PORCH CONDITION: | | | | |
| WALL CONDITION: E WINDOW CONDITION: E | | | INTERIOR CONDITION: | _ | Г | G | r |
| WINDOW CONDITION: E | - ч | Г | | | | | |



| DATE OF AREA SETTLEMENT: | DATE TOWN OR ADDITION PLATTED: |
|--------------------------|--------------------------------|
| ORIGINAL OWNER: | |
| OWNER ORIGINS: | |
| OWNER INFO: | |
| | |
| | |
| OTHER OWNERS: | |
| OTHER OWNERS: | |
| | |
| | |
| | |
| CICNIEICANT DEDCON. | |
| SIGNIFICANT PERSON: | |
| BUILDER: | |
| STATE CONTEXT TOPIC: | |
| | |
| HISTORY NOTES: | |
| | |
| | |
| | |
| | |
| | |
| | |
| PLANNING | |
| PUBLIC SUPPORT: Y or N | HIGH RESEARCH VALUE: Y or N |
| VANDALISM: Y or N | ALTERATIONS: Y or N |
| THREAT: Y or N | DETERIORATION: Y or N |
| SITE PROTECTED: Y or N | MAINTENANCE: Y or N |
| | STABLE: Y or N |
| | |
| | tc.): |



SKETCH MAP



| PHOTOGRAPHER: _ | ROLL NUMBER: | |
|-----------------|-------------------|--|
| DATE OF PHOTO: | PHOTO NUMBER: | |
| | CAMERA DIRECTION: | |
| | | |